### **SOUTH EAST LINCOLNSHIRE AUTHORITY MONITORING REPORT 2016/17**

# **HOUSING - FACT SHEET 2**



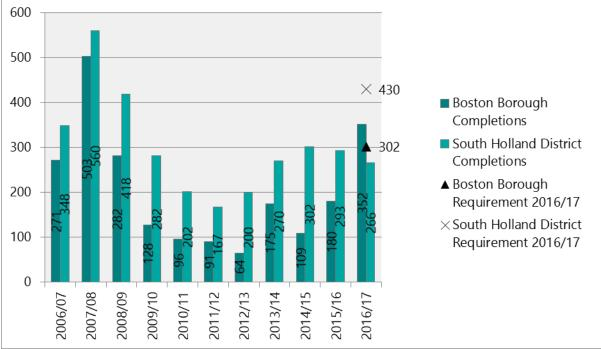
#### Introduction

- Both Boston Borough Council and South Holland District Council have responsibilities to ensure that sufficient housing is available to meet the local community's needs.
- Assessments of housing need have identified a requirement for around 302 homes in Boston Borough and 430 homes in South Holland every year until 2036.
- This fact sheet examines the progress of housing developments in both Boston Borough and South Holland District over the period 1st April 2016 to 31st March 2017. However, owing to staff shortages and those that remained focussing on the preparation of the new South East Lincolnshire Local Plan some data for South Holland is not available.

#### What has been achieved?

House Build Rates: There was a year on year reduction in house build rates from 2007/08 to 2011/12 in South Holland District – this trend extends to 2012/13 in Boston Borough. However since 2011/12, the number of homes built in South Holland increased 4 years in a row, before falling slightly last year and again this year. In Boston Borough, house build rates have increased in 3 of the 4 years since 2012/13. In 2016/17, 352 homes were built in Boston Borough while 266 were completed in South Holland District. Boston Borough therefore exceeded its annual requirement whilst South Holland District fell short of it.





Source: Boston Borough Council and South Holland District Council

Five-Year Housing Land Supply: The National Planning Policy Framework (NPPF) 2012 sets out a minimum requirement for local authorities to provide a five-year supply of deliverable housing land. Due to the trend of persistent under delivery of housing across the Plan Area,

an additional buffer of 20% has been applied in both Boston Borough and South Holland District. This is in line with the NPPF and creates a realistic prospect of achieving the planned

supply whilst ensuring choice and competition in the market for land. As of 31st March 2017, the five year housing land supply for South Holland District Council is **4.7** years. In comparison Boston Borough Council have a housing supply of **4.6** years. In the event that a Council cannot demonstrate a five-year supply of deliverable housing sites, it is required to consider favourably planning applications for housing, having regard to the policies in the National Planning Policy Framework.



**Affordable Housing:** There are several challenges that a Local Plan has to meet and one of the most fundamental is to meet the housing needs of all the community. The provision of new affordable housing is a basic need for low income families and individuals that may be reliant on private rented accommodation that is inadequate or costly, or have little choice but to share overcrowded accommodation.

The affordable housing build rate in South East Lincolnshire has fluctuated throughout the last 11 years, with build rates reaching a low point in 2012/13 but since then build rates have generally improved. Up to the year 2036, the Boston Borough Strategic Housing Market Assessment (SHMA) (2015) identified a need for 250 affordable homes a year in Boston Borough whilst the Peterborough Sub-Regional Strategic Housing Market Assessment Update (2015) identified a need for around 284 affordable homes a year in South Holland. If the trend of past completions continues, the area will fall well below this requirement.

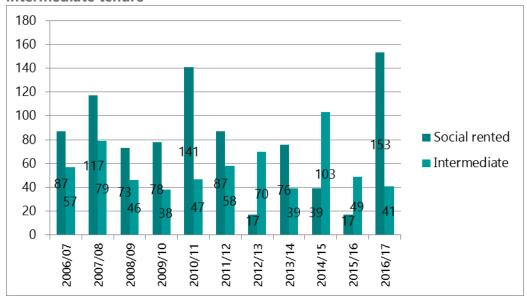
**Affordable completions in Boston Borough and South Holland District** 

	2006/07	2007/08	2008/09	2009/10	2010/11	2011/12	2012/13	2013/14	2014/15	2015/16	2016/17
Net additional dwellings completed	619	1,063	700	410	298	258	264	445	411	473	618
Affordable housing completions	144	196	119	116	188	145	87	129	161	113	197
Affordable completions as % of total net completions	23%	18%	17%	28%	63%	56%	33%	29%	39%	24%	32%

Source: Boston Borough Council and South Holland District Council

Since 2006/07, social rent housing completions have generally exceeded those for intermediate tenure.

## Net affordable housing completion in South East Lincolnshire: social rented and intermediate tenure



Housing completions on previously developed land (PDL): In order to promote regeneration and minimise Greenfield land take for development, it is important to maximise the re-use of previously developed land (often known as 'brownfield' land).

### **Net completions on Greenfield and Brownfield sites**



Source: Boston Borough Council and South Holland District Council

Boston Borough has a consistent record of delivering more dwellings on Brownfield sites than Greenfield sites although this year there is an increase in the development of dwellings on Greenfield land so that for the first time it is the dominant source. South Holland have only had three years when brownfield is the dominant source.

**Urban vs Rural Completions:** Generally, the majority of new dwellings completed since 2006/07 have been located in the urban areas of Boston Borough and South Holland District. In 2016/17, 293 dwellings were completed in Boston Borough urban area, which is 131 more than last year. In Spalding there has been a slight increase of 9 dwellings from last year. In the rural areas Boston Borough has seen the highest number of completions since 2010/11 and South Holland has seen a fall from last year but is still more than any year since 2009/10.

**Urban and Rural Gross Housing Completions in South East Lincolnshire** 

	2006/07	2007/08	5008/09	2009/10	2010/11	2011/12	2012/13	2013/14	2014/15	2015/16	2016/17	
BB Urban	179	364	212	106	120	86	31	117	100	162	293	Total
SH Crowland	15	28	5	3	3	11	1	32	4	4	5	urban
SH Holbeach	29	34	24	11	48	6	4	15	35	37	21	2016/17 =
SH Long Sutton	28	19	5	20	5	3	40	1	40	10	8	483 (78%)
<b>SH Sutton Bridge</b>	42	18	3	12	18	4	0	3	12	3	2	
SH Spalding	145	336	287	158	78	71	125	175	160	145	154	
SH Rural	89	105	94	78	50	72	29	44	51	93	76	Total rural
BB Rural	102	139	76	33	66	5	33	58	9	18	59	2016/17 = 135 (22%)

Source: Boston Borough Council and South Holland District Council

**Providing a Mix of Housing:** Providing a mix of property types is not only important in meeting housing needs but is also important in delivering sustainable development for the community. The NPPF sets out that authorities should plan for a mix of housing based on current and future demographic trends, market trends and the needs of different groups in the community. An appropriate mix of property types should be delivered for both market and affordable housing. Both councils continue to work with house builders to ensure the housing mix on new sites is appropriate. Dwelling size is continually monitored to ensure the housing stock meets needs and aspirations. The figures below show a breakdown of affordable housing completions by dwelling size.

Dwelling size by bedrooms: SHMA requirement and actual delivery

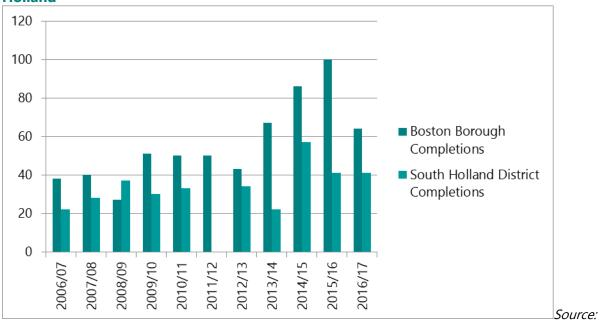
	Boston Borough		South Holland District				
	SHMA Affordable Housing Requirement %	2007-2017 % Average Affordable Completions	SHMA Affordable Housing Requirement %	2007-2017 % Average Affordable Completions			
1 Bed	10	10%	12	12%			
2 Bed	35	31%	31	36%			
3 Bed	40	27%	40	38%			
4+ Bed	15	15%	17	14%			

Source: Boston Borough Council and South Holland District Council

As can be seen from the table above, Boston Borough Council requirements for 1 and 4+ bed affordable homes were achieved whilst the area fell below its 2 and 3 bed requirement. In comparison, completions of 1 and 2 bed homes in South Holland District met or exceeded its requirement whilst for 3 and 4+bed homes completions fell below the requirement.

**Housing Density:** Higher residential densities help to achieve more sustainable forms of development, by reducing the use of 'greenfield' land and making the best use of the limited amount of land available for development.

## Average density of housing on large schemes completed in Boston Borough and South Holland



Boston Borough Council and South Holland District Council

The graph above sets out the densities (dwellings per hectare) of sites of 10 or more dwellings completed in South East Lincolnshire from 2006/07. Generally, Boston Borough has provided higher density development than South Holland and this is probably as a result of greater brownfield development. Densities have fluctuated from a low of 27 in 2008/09 to a high of 100 last year. In comparison South Holland development has fluctuated between 22 and 57.

Accommodating Gypsy's and Travellers: The Boston and South Holland Gypsy and Traveller Accommodation Assessment (GTAA) (2016) identifies a need for the provision of additional permanent residential pitches for gypsies and travellers as well as a residential plot for travelling show people. In the year 2016/17, permission was granted retrospectively for a permanent traveller site for 3 mobile caravans and 3 touring caravans in Gosberton Clough (South Holland). Site allocations for additional pitches will be considered in the emerging South East Lincolnshire Local Plan 2011-2036.

**Dwellings with Planning Permission Outstanding:** Outstanding permissions are composed of a) dwellings not yet completed on sites currently under construction (a dwelling could either be under construction or simply not started) and b) dwellings on sites where no development activity has occurred.

As at 31<sup>st</sup> March 2017, there were 2,476 dwellings with outstanding planning permission in Boston Borough and 2,051 dwellings in South Holland District. Of these, 26 were on

allocated sites in Boston Borough. The number on allocated sites in South Holland District is not available.

Outstanding permissions give some indication of where future development may occur; though it should be remembered that not all permissions will be implemented.